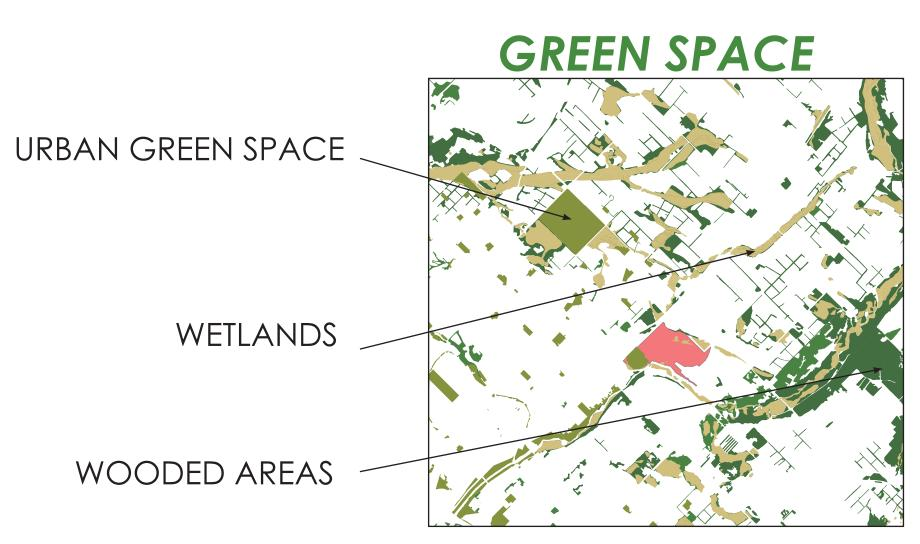


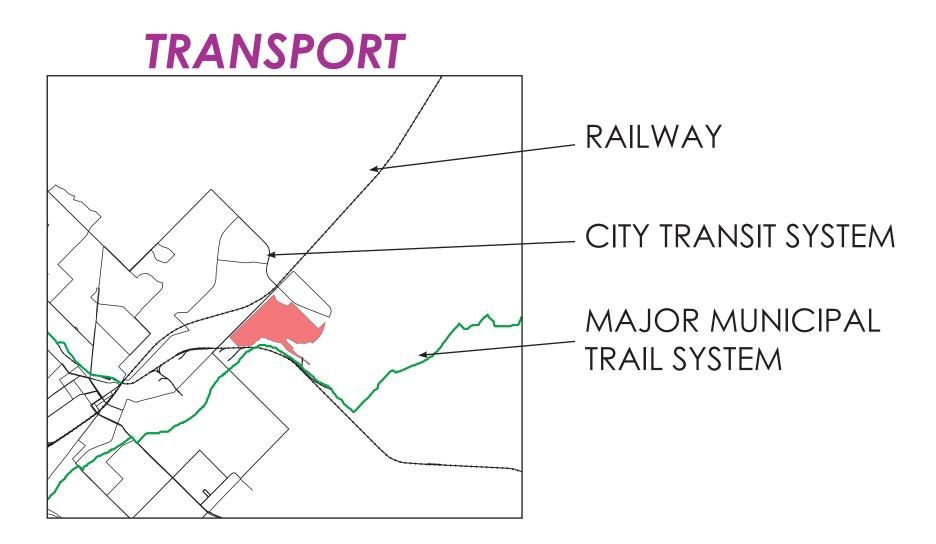
**SURROUNDING CONTEXT** 

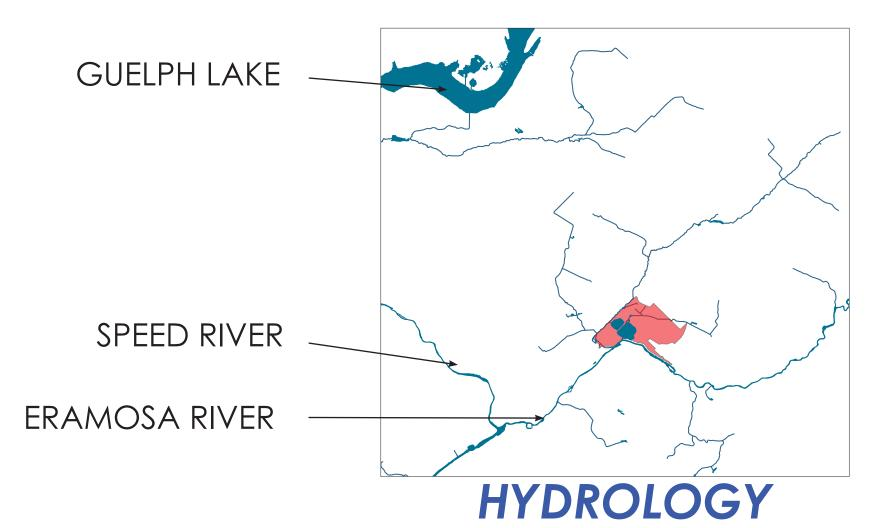
## BACKGROUND

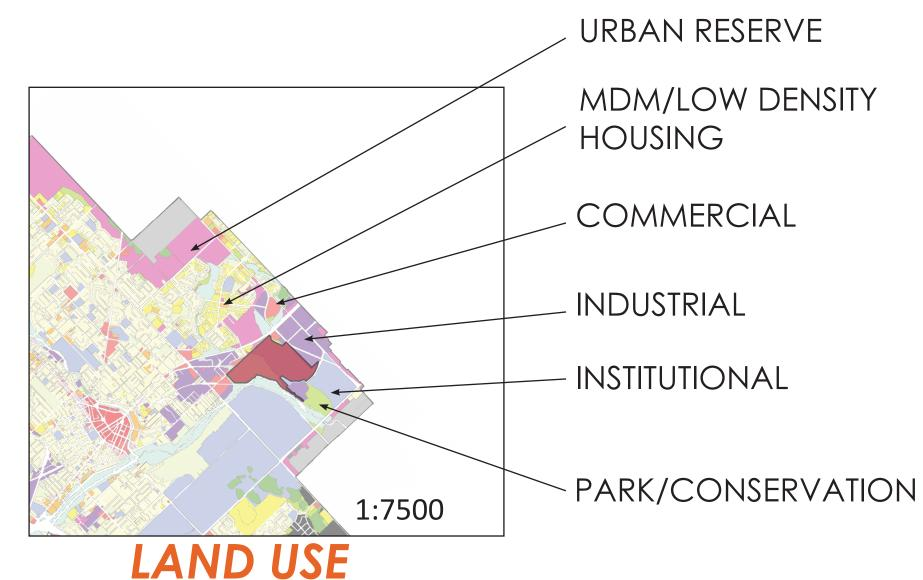
PREVIOUSLY KNOWN AS THE GUELPH CORRECTIONAL CENTRE, THE 92 HECTARE SITE PROVIDES A SPECIAL PLATFORM TO SUPPORT THE YORKLANDS COMMUNITY COLLEGE CAMPUS. WITH CULTURAL HERITAGE FEATURES DATING BACK TO THE 1900'S AND BREATHTAKING NATURAL AND MAN-MADE LANDSCAPES, IT IS OUR MANDATE TO INTEGRATE AN INNOVATIVE, SUSTAINABLE, AND EDUCATIONAL HUB BY CONSIDERING FUTURE SURROUNDING DEVELOPMENTS SUCH AS THE GUELPH INNOVATION DISTRICT ACROSS THE RIVER, AND MAINTAINING THE UNIQUE CHARACTERS THE SITE HAS TO OFFER.

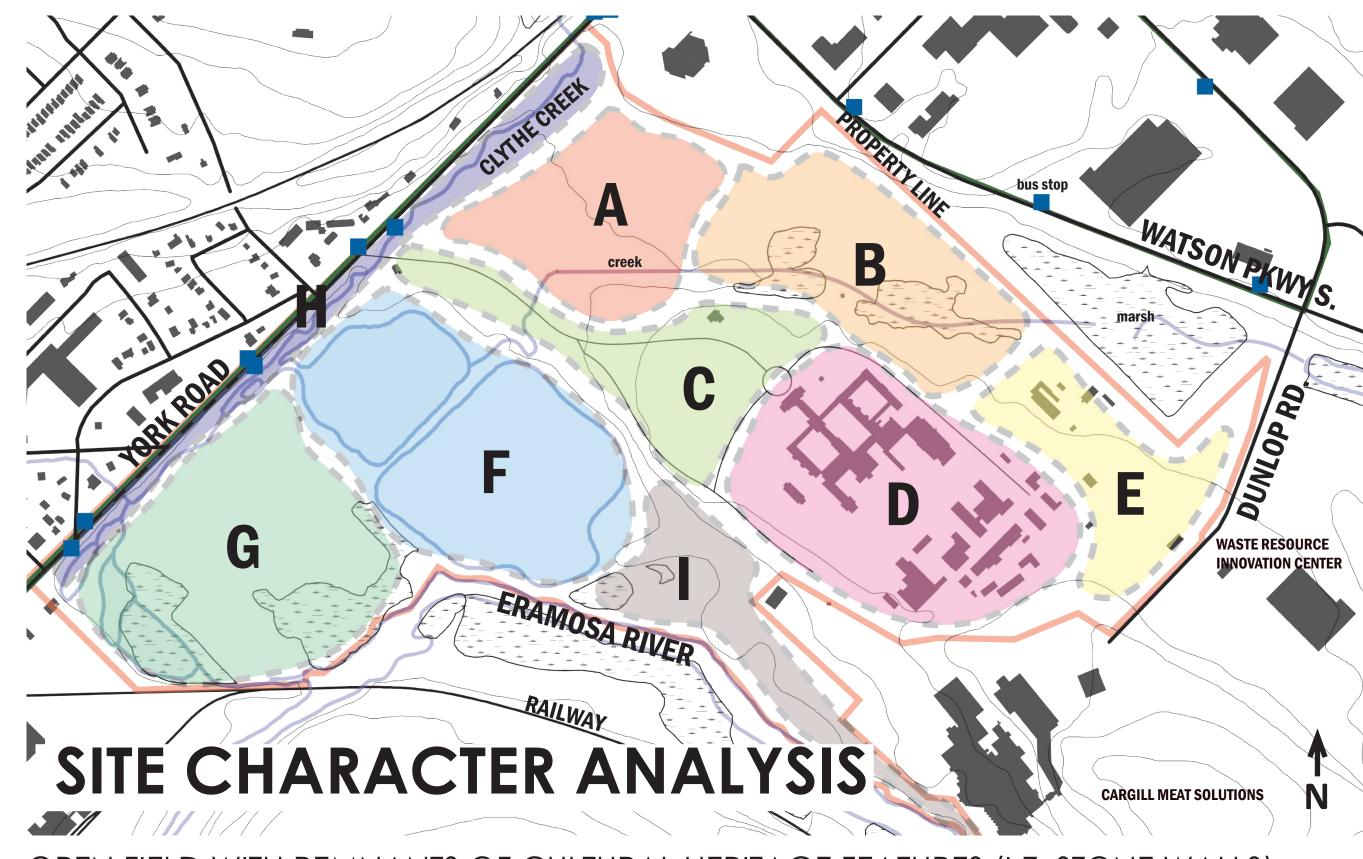
## THE YORKLAND SITE IS WELL-INTEGRATED INTO THE CITY BUT IT ALSO DEPENDS ON ITS CONNECTIONS WITH THE SURROUNDING CULTURAL, NATURAL, AND SOCIAL LANDSCAPES TO THRIVE.



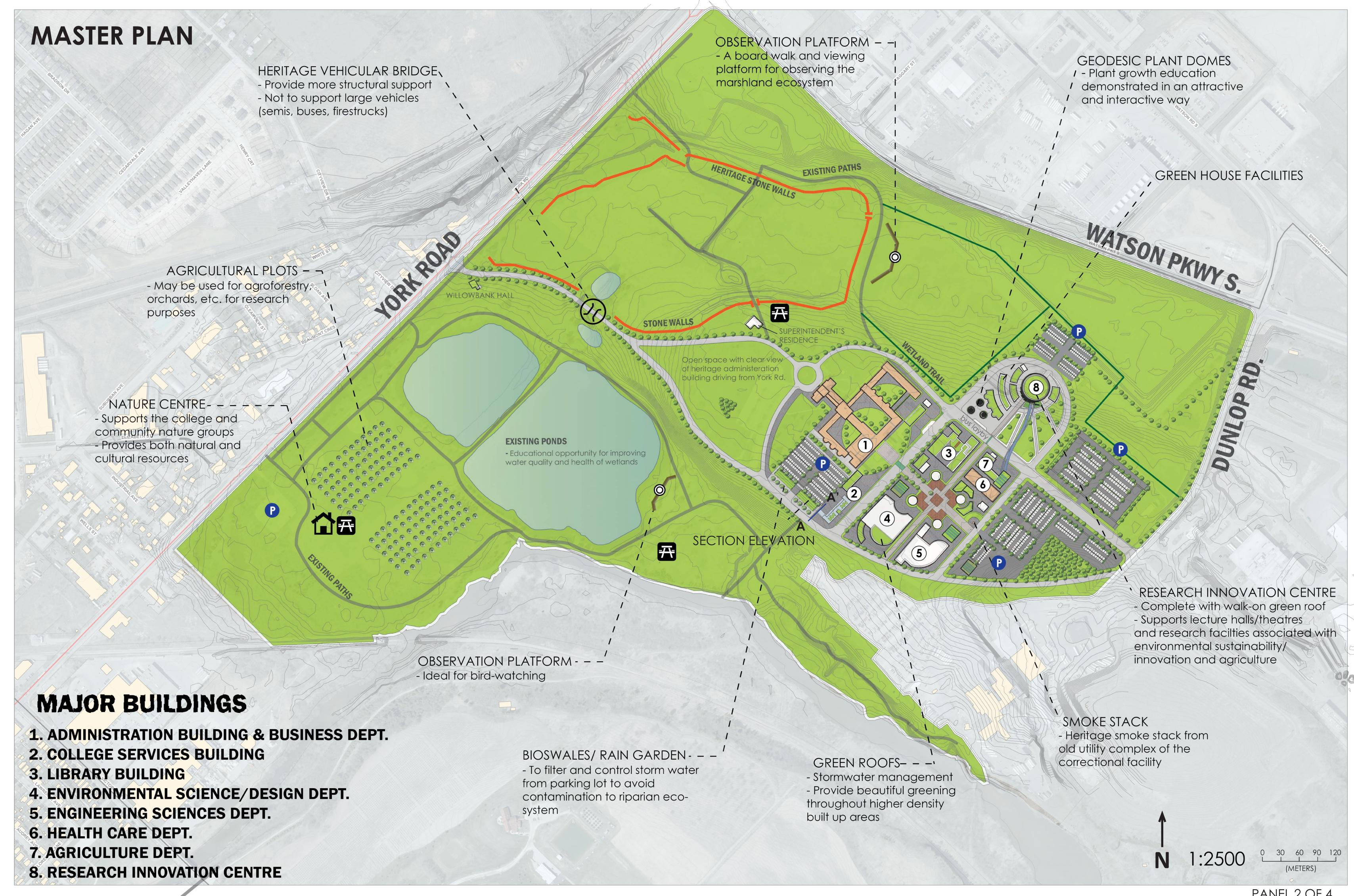










- OPEN FIELD WITH REMNANTS OF CULTURAL HERITAGE FEATURES (I.E. STONE WALLS). PRONE TO FLOODING DUE TO PROXIMITY OF CREEK AND PONDS. SHOULD BE MAINTAINED AS A KEY NATURAL AND CULTURAL HERITAGE AREA.
- OPEN MARSHLANDS SUITABLE FOR LIGHT TRAILS AROUND WETLAND AND NATURAL INTERPRETATION. SHOULD BE MAINTAINED AS A KEY NATURALIZED AREA.
- GRAND ENTRANCE-WAY TO CAMPUS CROSSING A HERITAGE BRIDGE. SHOULD GRADUALLY REVEALS MORE OPEN SPACE TO EMPHASIZE THE GRANDEUR OF THE OLD ADMINISTRATION BUILDING. POTENTIAL FOR MORE TREES.
- PREDOMINANTLY BUILT UP WITH HERITAGE BUILDINGS TO REMAIN. BUILDINGS IN DISREPAIR WILL BE REMOVED AND REPLACED WITH BUILDINGS TO BE INTEGRATED INTO THE HERITAGE LANDSCAPE. CURRENTLY FAIRLY RESTRICTED AND HAS OPPORTUNITY FOR IMPROVED CIRCULATION THROUGHOUT ALL AREAS OF THE SITE.
- OLD GREEN HOUSE AREA ADJACENT TO STORM WATER WETLAND. VERY OPEN, FEW TREES, GOOD ACCESS SOLAR RADIATION FOR AGRICULTURAL OPPORTUNITIES.
- MAN-MADE POND AREA WITH CAPABILITIES FOR NATURE WATCHING PLATFORM AND TRAILS. BIODIVERSITY ENHANCEMENT RECOMMENDED.
- SPORTS FIELD THAT IS PRONE TO FLOODING. WET AREA ASSOCIATED WITH ADJACENT WETLAND AND PROXIMITY TO RIVER. POTENTIAL FOR RECREATION, AGRICULTURE, AND NATURE INTERPRETATION.
- CLYTHE CREEK RUNNING ALONG BEAUTIFUL MAN-MADE HERITAGE STRUCTURES (I.E. STONE FEATURES, WATERFALL) TO BE MAINTAINED.
- STRIP ADJACENT TO ERAMOSA RIVER AND CARGILL MEAT SOLUTIONS.
  WELL-FORESTED IN SOUTH-EAST SECTION. MORE OPEN NEAR PONDS. GOOD OPPORTUNITY FOR NATURE-WATCHING AND REST AREA.




## **PERSPECTIVES**









SECTION

## DESIGN CONCEPT

THE DESIGN CONCEPT IS BASED ON A PATCH-CORRIDOR-MATRIX MODEL THAT EMPHASIZES THE IMPORTANCE OF LINKING **PAST** (HERITAGE, YORKLAND GREEN HUB), **FUTURE** (SUSTAINABILITY/INNOVATION, GUELPH INNOVATION DISTRICT), THE **NATURAL ENVIRONMENT**, AND **DEVELOPMENT**.

THE SUCCESS OF THE COMMUNITY COLLEGE RELIES ON EFFECTIVE CORRIDORS, THE MEANS OF TRANSFERRING THE FLOW OF ENERGY, RESOURCES, PEOPLE/WILDLIFE THROUGHOUT THE SITE AND BEYOND.

